


Connecting Populations of Greater horseshoe bat (Rhinolophus ferrumequinum) at the Northern **Border of their Distribution – a Modelling Approach** Markus DIETZ¹, Axel KRANNICH¹ & Jacques B. PIR²



Institut für Tierökologie und Naturbildung

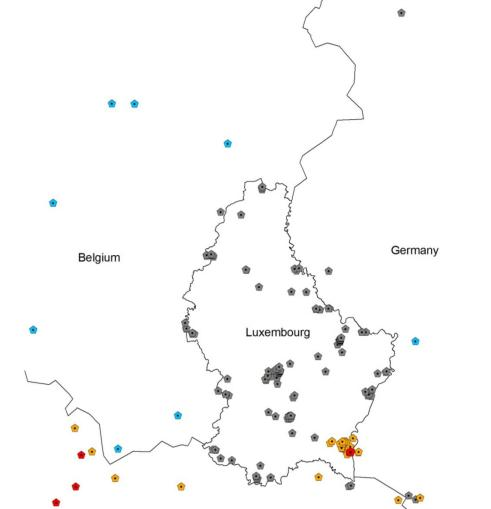
¹Institute of Animal Ecology and Nature Education, Altes Forsthaus, Hauptstr. 30, D-35321 Gonterskirchen, Germany; ²57, rue des Carrefours, L-8015 Strassen, Luxembourg

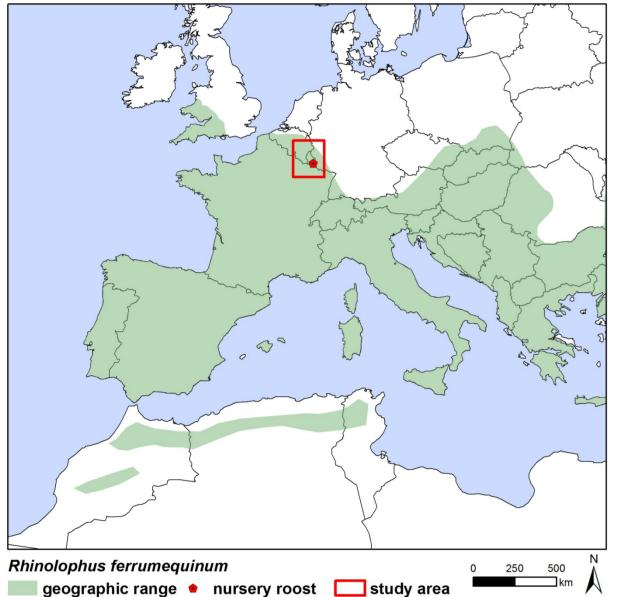
1. Introduction

Greater horseshoe bat (*Rhinolophus ferrumequinum Schreber, 1774*) population has undergone serious decline during the last decades in Western and Central Europe due to the loss of summer and winter roosts, poisoning, habitat alteration and fragmentation (Jones et al. 1995, Bontadina et al. 2000). Luxembourg shelters one of the last most Northern situated vital maternity colonies in the Upper Moselle valley counting 150 reproductive females (Fig. 1; Fig. 2).

Germany (Backes 2013, Harbusch 2008, 2010, unpubl. data).

Overall 26 starting points involving maternity colonies, major transit and hibernation sites were chosen to calculate cost-paths in between an to all 205 records.





As the building with the colony could be secured in 2011, a species action plan is being implemented to protect and restore foraging habitats and commuting flight paths in order to increase the carrying capacity of the landscape for this species.

Fig. 1: Luxembourg shelters a vital maternity colony of the critically endangered greater horseshoe bat (R. ferrumequinum) at the north-western distribution range of this species. (Geographic range: map IUCN Red List of Threatened Species).

In order to the fact that habitat fragmentation contributes to population decline, we aim to increase habitat connectivity with still existing maternity colonies and hibernation sites in northern France, western parts of Germany and eastern regions of Belgium. Furthermore we started to identify, protect and prepare dispersal paths, allowing the species to recover and spread to former repartition areas in Western and Central Europe.

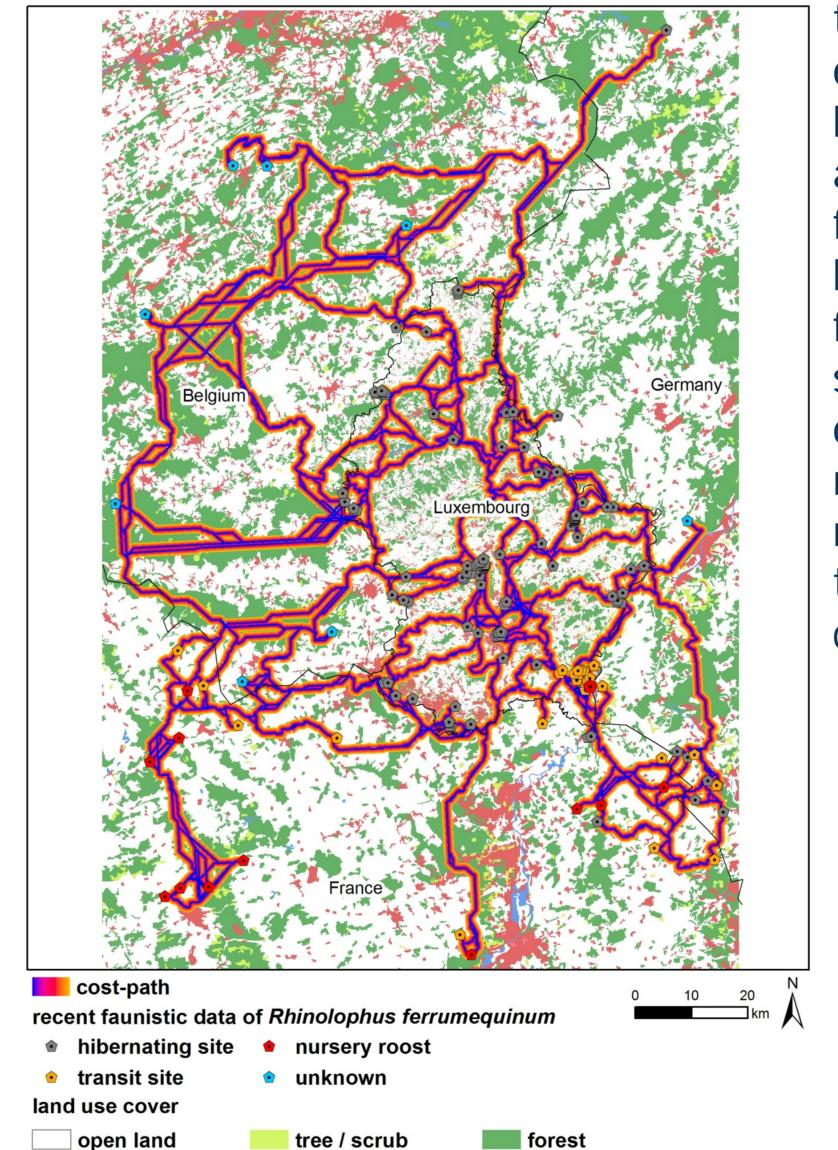




Fig. 3: Compiled map with current data of R. ferrumequinum and land use cover of Luxembourg and adjacent regions of Belgium, Germany and France.

3. Results

Analysis of cost-distances and the calculation of cost-paths between the Luxemburgish *R. ferrumequinum* colony and adjacent populations show that



the bats depend on the availability of traditional landscape elements like orchards and hedgerows adjacent to human settlings and from woodland areas in open landscape. We identified potential flight pathways (Fig. 4) as scientific authoritative predictions of connectivity and habitat fragmentation between existing maternity colonies, colonies and their foraging areas and between colonies and hibernating sites.

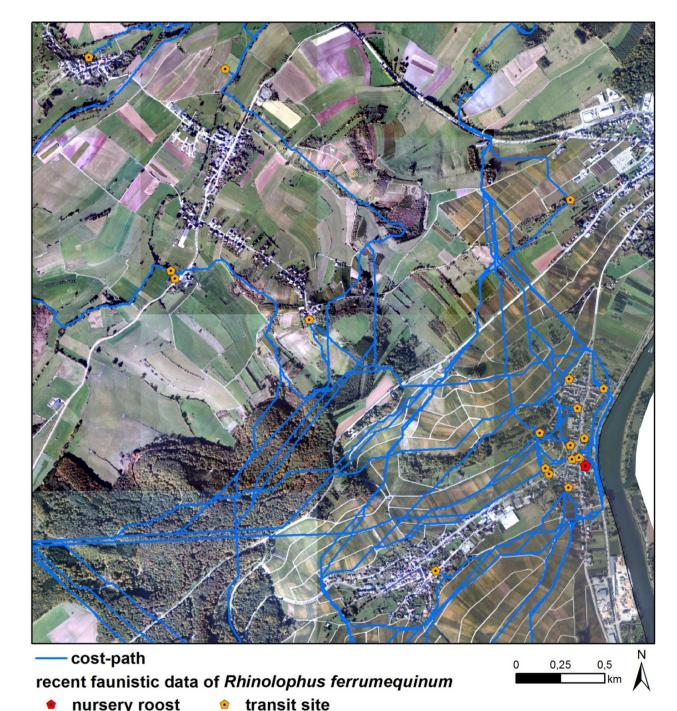


Fig. 2: Roost site with R. ferrumequinum (and Myotis emarginatus) and landscape in the Moselle valley.

2. Methods

We assessed the impact of habitat fragmentation and the functional connectivity of the landscape by using ESRI ArcGIS "low cost-distance" analyse and calculating cost-paths between known greater horseshoe bat populations. The study area covered Luxembourg (2.586 km²) and adjacent parts of western Germany (Rhineland-Palatinate, Saarland), northern France (Lorraine) and Belgium (Wallonie). This lead to a research area of 19.300 km² in the dimensions of 113 km east-west and 171 km north-south direction. Available landscape data of Luxembourg (OBS - Occupation Biophysique des *Sols*) as well as CORINE Land Cover data (2006) were used for the adjacent areas of Germany, France and Belgium.

The data of 3.559 fixes from 26 radio-tracked individuals of R. *ferrumequinum*, were used to assess habitat preferences (Dietz et al. 2013) and to retain 6 relevant land use classes (Tab. 1) at a raster with 4 x 4m spatial resolution.

Tab. 1: Six different land use classes as used for landscape modelling identified relevant for R. ferrumequinum.

land use class

habitats

Fig. 4: Map of cost-pathways of greater horseshoe bat for Luxembourg and adjacent regions at its northern distribution area as calculated by costdistance analyses.

urban areas

vegetation in urban areas

As this grid of low-cost pathways helps to identify connectivity corridors between greater horseshoe populations on a transboundary level, a superior resolution (Fig. 5) leads to the identification of important linear key landscape structures on a regional and even municipality scale.

4. Perspectives

water

Fig. 5: Map of cost-pathways identifying important connectivity corridors around the last reproduction colony of greater horseshoe bat in the Upper Moselle valley.

urban areas	settlements, industry, roads, parking, sealed areas,
vegetation in urban areas	grass verges, parkland, gardens,
water	water bodies, riparian vegetation, reed,
forest	deciduous, mixed and coniferous forests, forest edges,
tree / scrub	orchards, vineyards, hedges, solitary trees, tree alleys,
open land	grass land, meadows, pastures, arable land,

For calculating landscape paths, every land use class was attributed to a different migration resistance index for the bats extrapolated from own radiotracking data and reclined to the study of Tournant et al. 2013 (Tab. 1). High cost values represent high migration resistance.

Then all faunistic data (n = 205; Fig. 3) of *R. ferrum equinum* within the research area were compiled for Luxembourg (Pir 1994, Harbusch et al. 2002, own unpubl. data), France (CPESCP 2009), Belgium (EUROBATS 2006) and

Modelling potential flight paths for the highly endangered greater horseshoe bat is a scientific instrument in species conservation policy. It is appropriate to identify and to protect subsequently landscape structures and assure the connectivity between populations. Modelling also displays evident deficiency zones with gaps in natural landscape structures between different bat roosts and also between roosts and feeding grounds as well as fatal points where traffic infrastructures as roads and motorways are crossing migration and flight paths of (greater horseshoe) bats.

The identified corridors of an important indicator species should be integrated in local development schemes, overall plans, forest management plans and biodiversity and species protection programmes even for the conservation of other threatened animals like e.g. the european wildcat (*Felis s. silvestris;* Pir et al. 2012).

GOUVERNEMENT DU GRAND-DUCHÉ DE LUXEMBOURG

Ministère du Développement durable et des Infrastructures

This research project was financed by Nature and Forest Agency Luxembourg

Backes, K. (2013): Untersuchungen zur Raumnutzung und dem Quartiernutzungsverhalten der Großen Hufeisennase (*Rhinolophus ferrumequinum*, SCHREBER 1774) im westlichen Saarland. Unveröff. Masterarbeit Universität Trier, Fachbereich VI-Geowissenschaften, Fach & R. Arlettaz (2008): Changes in prey abundance unlikely to explain the demography of a critically endangered Central European bat. Journal of Applied Ecology 45: 641-648. CPEPESC (2009): Connaître et protéger les Chauves-souris de Lorraine. Ouvrage collectif coordonné par Schwaab, F., Knochel, A. & Jouan, D. Ciconia, 33 (N. sp.): 562 pp. Dietz, M., Hillen, J., Pir, J. (2013): Does the survival of greater horseshoe bats and Geoffroy's bats in Western Europe depend on traditional cultural landscapes? Biodivers Conservation 22: 3007-3025. EUROBATS (2006): Implementation of the agreement on the conservation of populations of European bats, National Report of Belgium (Walloon Region) 2003-2006, Report No. Inf.EUROBATS.MoP5.13b. Division de la Nature et de Forêts, Direction de la Nature et de Forêts, Direction de la Nature. 17 S. Harbusch, C., E. Engel & J.B. Pir (2002): Die Fledermäuse Luxemburgs. Ferrantia 33: 152 pp. Jones, G., Duvergé, P.L. & R.D. Ransome (1995): Conservation biology of an endangered species field studies of greater horseshoe bats. Symposia of the Zoological Society London 67: 309-324. Harbusch, C. (2008): Endbericht zum Werkvertrag über die Populationsentwicklung der Großen Hufeisennase in Siersburg (Gemeinde Rehlingen-Siersburg), Folgebericht 2009, Unveröff. Gutachten i.A. des Landesamtes für Umweltschutz, Saarbrücken. Pir, J. B. (1994): Etho-Ökologische Untersuchung einer Wochenstubenkolonie der Großen Hufeisennase (*Rhinolophus ferrumequinum*, SCHREBER 1774) in Luxemburg. Diplomarbeit am FB Biologie, Justus-Liebig-Universität Gießen: 90 pp. Pir, J. B. (1994): Etho-Ökologische Wildkatze (*Felis s. silvestris* Schreber 1777) in Luxemburg von Wildbrücken zur Vernetzung von Wanderkorridoren für die Europäische Wildkatze (*Felis s. silvestris* Schreber 1777) in Luxemburg. Diplomarbeit am FB Biologie, Justus-Liebig-Universität Gießen: 90 pp. Pir, J. B. (1994): Etho-Ökologische Wildkatze (*Felis s. silvestris* Schreber 1777) am Beispiel von Pettingen/Mersch (Luxemburg). Bull. Soc. Nat. Lux. 112: 59-71. Ransome, R. D. & Hutson, A. M. (2000): Action plan for the conservation of the lesser horseshoe bat in Europe Publishing: Nature and Environment No. 109: 57 pp. Tournant, P., Afonso, E., Roué, S., Giraudoux, P. & J.-C. Foltête (2013): Evaluating the effect of habitat connectivity on the distribution of the lesser horseshoe bat in Europe Publishing: Nature and Environment No. 109: 57 pp. Tournant, P., Afonso, E., Roué, S., Giraudoux, P. & J.-C. Foltête (2013): Evaluating the effect of habitat connectivity on the distribution of the lesser horseshoe bat in Europe Publishing: Nature and Environment No. 109: 57 pp. Tournant, P., Afonso, E., Roué, S., Giraudoux, P. & J.-C. Foltête (2013): Evaluating the effect of habitat connectivity on the distribution of the lesser horseshoe bat in Europe Publishing: Nature and Environment No. 109: 57 pp. Tournant, P., Afonso, E., Roué, S., Giraudoux, P. & J.-C. Foltête (2013): Evaluating the effect of habitat connectivity on the distribution of the lesser horseshoe bat in Europe Publishing: Nature and Environment No. 109: 57 pp. Tournant, P., Afonso, E., Roué, S., Giraudoux, P. & J.-C. Foltête (2013): Evaluating the effect of habitat connectivity on the distribution of the lesser horseshoe bat in Europe (Public to the conservation of the lesser). maternity roost using landscape graphs. Biological Conservation 164: 39-49.